REGULATIONS AND RECOMMENDATIONS FOR VISITORS:

Every year, thousands of people visit this island, so each individual action is multiplied by thousands. That is why it is so important that you take this regulation into account.



In case of



Take your rubbish home with you. There are no refuse containers on the islands. Put out your cigarette butts and take them back with you.



Do not disturb or feed the animals. Don't take or tear off mussels, limpets, periwinkles, etc. from the rocks either.



Do not pick any flowers or fruit. They are necessary for plant development and as a food resource for many animals.



Do not stray from signposted paths. Don't access dunes or cliffs. Your safety and the conservation of many species depend on it.



Do not take any shells from the beach or any other natural element.



Do not make any noise that may disturb the peace.




Sport fishing is prohibited.





The lighting of fires is prohibited.



Camping is only permitted on the campsite.



Drones and kites are forbidden.




Bringing animals is forbidden (except guide dogs).



Park authorisation is needed for sailing, anchoring or scuba diving: www.iatlanticas.es.

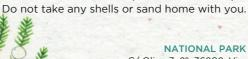
Law 15/2002, Decree 274/99, Law 42/2007, Decree 177/2018.



DID YOU KNOW THAT ...?

...the beach sand is so fine and white because its quartz grains are thousands of years old?

This sand comes from the erosion of granite—the most abundant rock on these coasts. The white sand is made up of quartz—a mineral that is highly resistant to erosion. The darker sand, of softer minerals, has been disappearing.



NATIONAL PARK OFFICE: C/ Oliva 3, 2º, 36202, Vigo / T. 886218090 VISITORS CENTRE: C/ Palma 4,36202, Vigo / T. 886218082

iatlanticas@xunta.gal / www.illasatlanticas.gal/es www.facebook.com/ IllasAtlanticasGalicia www.instagram.com/pnillasatlanticasgalicia/

Give your brochure a new life. Take it back to the info point







A NATIONAL PARK HIDDEN UNDER THE WATER

This is a very unique protected space, since most of its surface is sea. The islands of Cíes. Ons and Sálvora emerge, creating a natural barrier that protects the Rias Baixas from the harshness of the ocean, while Cortegada is sheltered by the ria.





Limits of the National Park. Total area: 8,480 ha.

DIFFERENT LANDSCAPES TO GET TO KNOW ON THE ISLAND:

THE BEACHES are located on the calmer part of the coast, where the sea deposits the sand. This sand is retained by the dune plants, thus preventing beach erosion.



THE EDGES OF THE CLIFF, on the most exposed coast, where the sea hits the rocks. Shhh ...! There is a nursery for sea birds.

refuges on these islands.



THE SCRUB. Gorse bushes are protected by their thorns and serve as a refuge for many animals. Their spectacular flowers tinge the islands with yellow in spring.





It can withstand the strong the trees.



Distance: Information point-Porta lighthouse 2,6 km **Duration (ONE WAY):** 1 h **Height variation:** 55 m

PORTA LIGHTHOUSE ROUTE

· Take water.

don't forget to

wear a hat and

sport shoes.

· Use sunscreen and

The section paved with

cement (*) is from the

junction of Figueiras

beach to the port of

the map with:

Carracido. Marked on

(*) Some stretches with

slopes greater than 10%.

More info about the

routes on the park's

website.

The least steep of the walks, and entirely by the sea. Walkers can see fishes in the lake, the beach and the Nosa Señora Dunes as well as the rocky landscape of the "Freu da Porta", from the lighthouse of the same name.

the islands.

PEITO LIGHTHOUSE ROUTE

Distance: Information point-Faro do Peito 2,5 km **Duration (ONE WAY)**: 1 h **Height variation:** 60 m

This route take us around the North Island, from the Muxieiro Dune to the Monteagudo cliffs, from where we can marvel at the view of the island of Ons, and the Costa da Vela cliffs.